### Weeds and Pest Animals

(M) Issue: Weeds often take advantage of post-fire conditions as nutrient-rich ash beds and exposed soils create conditions conducive to weed invasion. Some weeds are dispersed by wind or water, while fleshyfruited species are often spread by birds and flying foxes. Many feral animal species also boom post-fire, as there is a surplus of carrion for scavengers to eat and reduced protection for prey species from hunters.

#### Actions

1. Allow time for land to recover before entering. Vegetation regrowth, even weeds, provide essential cover for fragile soil. This:

- -Allows natives to establish
- -Protects fragile soil from erosion
- -Reduces disturbance for native fauna

2. Focus weed management on adjacent, unburnt areas to minimise transfer of weeds into vulnerable land or waterways

3. Implement feral management strategies including baiting, aerial culling, trapping and fencing. (Try to coordinate feral control with neighbours for best results)

4. Ensure all vehicles and equipment entering your property are clean and free of weeds

5. Tend to perennial grasses and weeds that produce large amounts of seeds first

6. Wait until the site has recovered before attending to woody weeds

7. Allow weeds that have survived the fire by suckering or coppicing (e.g. Lantana, Blackberry) to grow at least knee-high before treating with herbicide

8. Cut and paint or spot spray herbicide to weeds to reduce competition with native regrowth, according to label directions

#### Woody weeds likely to invade after fire:

- >Ground Asparagus (Asparagus aethiopicus)
- >Privet species (Ligustrum spp.)
- >Blackberry (Rubus fructicosus aggregate)
- >Lantana (Lantana camara)
- >Groundsel Bush (Baccharis halimifolia)
- >Blackberry Nightshade (Solanum nigrum)
- >Fireweed (Senecio madagascariensis)

>Bitou Bush and Boneseed (Chrysanthemoides monilifera)

>*Fabaceae* family such as:

-Scotch Broom (Cytisus scoparius) -Gorse (Ulex europaeus)



You should first attend to perennial grasses such as African Lovegrass (Eragrostis curvula), Coolatai Grass (Hyparrhenia hirta), South African Pigeon Grass (Setaria sphacelata), Serrated Tussock

African Lovegrass (Eragrostis curvula)

(Nassella trichotoma), and other species that produce large quantities of seed quickly post-fire. The use of herbicides after fire has been found to be helpful when controlling these four exotic grasses.

Post-fire is also a great time to control or eradicate Lantana (Lantana camara). Germinating and resprouting Lantana is vulnerable to herbicide treatment. Unburnt and recovering areas in BMAD (Bell Miner Associated Dieback) susceptible regions

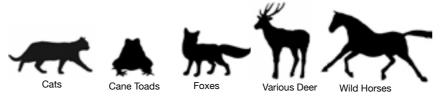


and ecosystems will most likely suffer added impacts after fire if Bell Miner birds (Manorina *melanophrys*) move in from burnt areas. You should also look out for invasive vines such as Cats Claw (Dolichandra

Fleabane (Conyza spp.)

unguis-cati), as they can become a problem over time. Annual wind-dispersed weeds like Fleabane (Convza spp.) or Raqweed (Ambrosia spp.) pose a smaller threat as they will likely be shaded out once a canopy returns in wooded areas. Refer to the Hotspots Fire, Weeds and Native Vegetation report\* for more information.

#### Feral animals to monitor after fire:



We acknowledge the Traditional Owners of Country throughout Australia and recognise their continuing connection to land, waters and culture. We pay our respects to their Elders past, present and emerging and acknowledge their contributions to fire management in the past and into the future.

Resources: \*hotspotsfireproject.org.au/ecological-resources; www.naturalresources.sa.gov.au/ samurrarydarlingbasin/publications/bushfire-recovery-and-biodiversity; Mortensen, S. (2003), Bushcare after fire, Bushcare Newsletter, Blue Mountains City Council

Picture Credits: Thredbo; Flickr Michael Jefferies; NCC/Wires; NCC; NCC; Gillian Basnett; Gillian Basnett; Mitchell Tulau/DPIE; Flickr Gerry; Flickr Peter Mackey; Flickr Tony Rodd; Vecteezy; Freepik renata.s



## **HOT**SPOTS FIRE PRO.

# **Managing Land Post-Fire**

Managing a landscape post-fire comes with many unique challenges. This fact sheet is designed to give you a brief overview of some of those challenges and actions you can take to mitigate them.

### Wildlife

(1.4.) Issue: While some native species have adaptations that help them survive some fires or exploit post-fire conditions, most are impacted by fire in some way. For those that do survive, there is likely to be limited food, water and shelter available. Many species also face additional pressure from factors such as land-clearing and climate change, and so are especially vulnerable at these times. Recovery actions should focus on threatened species first, as these are the most vulnerable.

#### **Injured Wildlife**

If you can, safely take injured animals to your nearest vet.

Call your local wildlife carer to let them know which vet you have taken the animal to.

Do not approach injured snakes, flying-foxes, large macropods, raptors or monitors as these must be rescued by trained specialists.

#### Wildlife Rescue:

www.wires.org.au/ or www.nwc.org.au/resources/ injured-wildlife-find-yournearest-rescue-group/

#### **1. Put out water** for surviving wildlife.

-Leave out mult of different dep

-Provide sticks to climb out on pebbles for inse -Place near veg shelter from fer

-Regularly refill

#### 2. Provide shelt for small animals b logs on the ground

3. Put out food you are making a o support them at le period of stress an Keep pets inside v wildlife.

Insectivorous bird lizards: Meal worr dry dog food (mus water to prevent d careful of attractin

Please ensure that you only carry out the suggested activities if conditions are safe to do so. Post-fire landscapes come with many hazards including tree fall, unstable ground and exposure to contaminates. Please proceed with caution

Resources: https://www.sgaonline.org.au/insect-hotels/; https://perfectpets.com.au/best-pet-blog/post/what-you-should-feed-wildlife-during-drought-andbushfires; www.wires.org.au/wildlife-info/wildlife-factsheets/bushfire-factsheet; www.naturalresources.sa.gov.au/samurrarydarlingbasin/publications/bushfirerecovery-and-biodiversity.

www.hotspotsfireproject.org.au

### Actions

iple shallow bowls ths for smaller animals and stones/ ects to land on etation to provide al species with fresh water er from predators y leaving fallen	quality budgie seed/ sm No sunflower seeds or l of spreading weeds in r <b>Possums:</b> Starchy veg (sweet potato, pumpkin apples, oranges, waterr herbs). No bread. <b>Kangaroos, wallabies,</b> Kangaroo pellets, lucerr horse pellets. No 'brass kale, cabbage, broccoli etc.)
by feeding wildlife commitment to ast during the initial d deprivation. while feeding	<ul> <li>4. Make your pool w</li> <li>Drape something or of your pool so anim out</li> <li>Check your pool reg including in the skim</li> </ul>
<b>Is, mammals and</b> ns and good quality t be offered with ehydration). Be g predators.	5. Put up nest boxes hotels to replace lost h trees. If an arborist is av chain-saw hollows coul investigated.

Seed/grain eating birds: Good nall parrot mix. read. Careful native areas.

and fruit corn. nelon and

wombats: ne chaff, ica' veg (i.e. bok choy

ildlife safe. ver the edge als can climb

gularly, mer box

and insect ollows and vailable. ld be

### Monitoring

(M) Issue: Monitoring the response of plants and animals post-fire allows you to better understand how your land is recovering. The insights you gain from monitoring can then be used in adaptive management, which allows you to make informed decisions about where to invest your time and resources.

#### Actions

- Write a monitoring plan for your property\*
- 2. Map where the fire affected your property
- 3. Record data regularly
- Set up photo points in critical areas

5. Place camera traps and acoustic recorders around your property (if you have the resources)

6. Use adaptive management to influence your management decisions

7. Write and update your Hotspots Property Fire Management Plan^





Point A immediately after fire

Point A 11 months after fire

A motion sensing camera

through the steps of creating a Property Fire Management Plan. These resources can be accessed at hotspotsfireproject.org.au/ecological-resources

Resources: \* The Hotspots Ecological Site Assessment & Monitoring of Bush Fire Managment Landholder Guide explains this in more detail. ^The Hotspots Workbook 1 takes you

Above is an example of photo point monitoring. Photo point monitoring allows you to record changes in the landscape and compare land management techniques over time.



A dingo seen by a camera trap

recording the species on your property. A camera trap can be left in position for weeks at a time, capturing an image only

is an effective way of

when something moves. This can be a useful tool when measuring feral animals as well as rare native species.

#### Types of monitoring include:

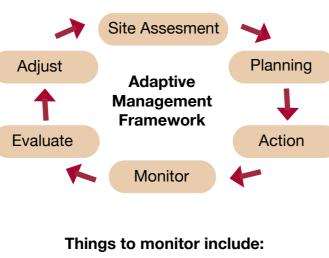
> Photo points - photos taken from the same location and compared over time e.g. 3, 6 or 12 months


- > Vegetation plot monitoring
- > Weed monitoring

> Visual assessment of vegetation, habitats, scats

> Motion sensing camera traps

> Fauna surveys (this can include spotlighting and pit-fall traps or a survey by ecologists, but ethical approval is needed to carry out these methods)





Weed invasior

Resources: Robichaud, P.R. and Ashmun, L.E. (2012) Tools to aid post-wildlife assessment and erosion-mitigation treatment decisions, International Journal of Wildland Fire; www.waterquality.gov.au/sites/default/files/documets/impacts-bushfires.pdf; www.agric.wa.gov.au/water-management/contaminated-farmdams; Government of South Australia (2015), Bushfire recovery and your property, Natural Resources Adelaide and Mt Lofty Ranges; www.waterquality.gov.au/ issues/bushfires



## Water and Erosion

(b) Issue: After the initial damage of fire, there are many secondary effects that can cause harm to your property. Thick layers of ash can make soil hydrophobic and a loss of vegetation often exposes topsoil to erosion, with many flow-on effects for water and soil guality. Freshwater systems can take between 5-20 years to fully recover from fire effects, therefore minimising erosion into water ways is crucial.

### Actions

1. Use Coir logs and erect silt fences around waterways to capture sediments

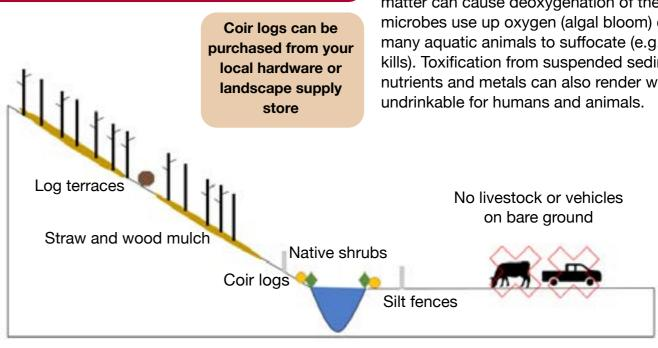
Plant native trees and shrubs to stabilise water banks and slopes

3. Create log terraces (or leave fallen trees) to prevent large organic matter entering waterways and prevent erosion

4. Use straw and wood mulch for large scale erosion control. Be careful of spreading weeds in native areas, local plant matter such as acacia thatch should be used where possible.

5. Minimise the use of vehicles and livestock on bare ground

6. Restrict livestock, feral animals and in some cases native animals from recovering areas.





Erosion damage in a creek bed



An algal bloom in a dam

Soil and other debris are often washed into waterways during the first big rainfall events after a fire. This can cause damage to water quality as well as creek structures.

Water quality can be impacted by large amounts of organic matter and sediment being washed into waterways. A loss of vegetation can also increase water temperatures, this

temperature increase plus the added organic matter can cause deoxygenation of the water, as microbes use up oxygen (algal bloom) causing many aquatic animals to suffocate (e.g. fish kills). Toxification from suspended sediment, nutrients and metals can also render water

Use monitoring program to Maintain a Property Fire Management Plan and implement actions regularly

1 vear